Anne Arundel County

Making a difference, together

Spriggs Farm Park Shoreline Improvements Public Meeting

Project No. P468700 Contract No. P468709

Presented by:

Anne Arundel County Department of Public Works with the Department of Recreation and Parks July 12, 2023



RECREATION AND PARKS ENJOY • EXPLORE • RESTORE

Important Meeting Information

- Tonight's meeting will be audio recorded.
- Any questions and answers will be mailed approximately 1 month from tonight's meeting to the attendees and those who received the original mailing.





Introductions

- Department of Recreation and Parks Bruce Bruchey (Project Manager)
- **Department of Public Works**
 - Melissa Harlinski (Project Manager)
- BayLand Consultants & Designers, Inc.

Anna Johnson, PE (Project Manager)





Agenda

- Park Improvements Project •
 - Background •
 - **Existing Conditions** •
 - Proposed Design Components
 - Schedule
 - Contact Information
- Q&A on Park Improvements Project







Project Background

- Location Magothy River on Bayberry Drive
- Approximately 57-acre park area which includes a cartop launch, natural areas, picnic area, historic residence, and approximately 800 Linear Feet of shoreline used for fishing and recreation.
- Erosion of ±2 feet/year that has resulted in safety concerns at the edge of the bank.
- The site does not comply with ADA Accessibility Requirements
- Design initiated in 2017 and presented to community on 2-4-2021. The initial design's excessive habitat impacts prevented regulatory approval.
- Redesign initiated in 2022.









Spriggs Farm Park Existing Conditions - West Shoreline

- Steep, eroded 15 feet high banks
- Eroded shoreline compromises integrity of safety fence











DPWandYOU.com | Making a difference, together

6

Spriggs Farm Park Existing Conditions - East Shoreline

- Sandy beach backed by eroded bank with exposed tree roots
- Eroding edge of marsh











Spriggs Farm Park Existing Conditions - Access Path

- Narrow, eroding path with exposed tree roots
- Grades too steep for ADA compliant access









Spriggs Farm Park Shoreline Improvement **Design Goals**

- Protect against further coastal erosion by implementing living shoreline techniques ۲
- Provide safe, natural transition from tidal to upland areas ۲
- Provide more formal kayak launch ۲
- Provide ADA-accessible path to kayak launch area ۲
- Increase coastal resiliency of park shoreline and upland area ٠





Community Meeting per Code § 17-2-107

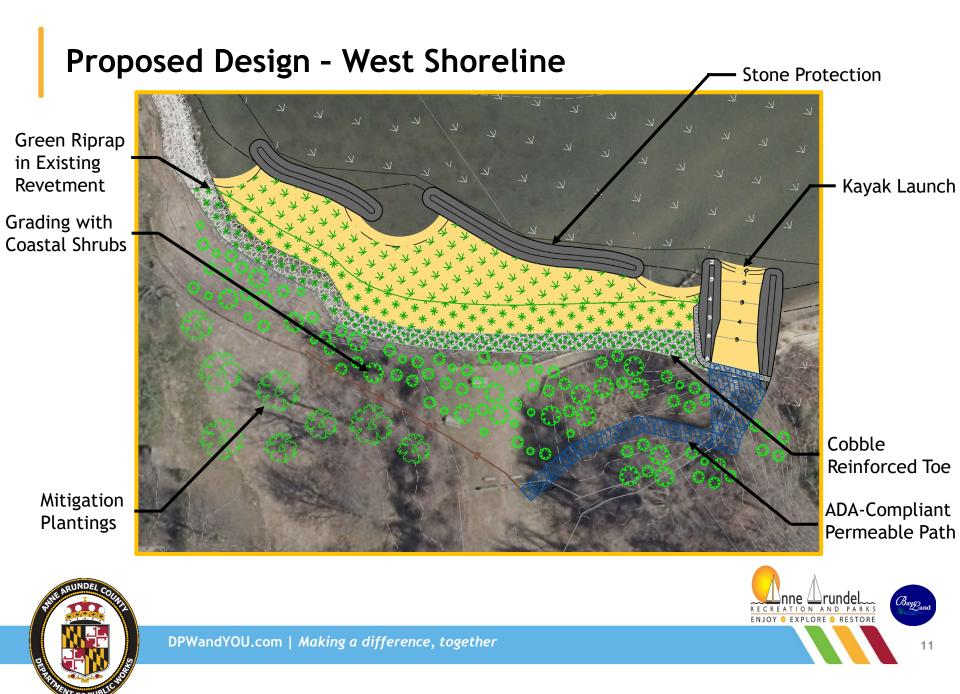
- Funding: Anne Arundel County (Capital Improvement Project)
- Address: 965 Bayberry Drive, Arnold, MD
- Property Owner: Public (Anne Arundel County)
- Grading Permit Number: TBD
- Zoning: OS Open Space
- Water & Sewer Type: Private well & portable
- Impacted Schools: Broadneck Elementary School (no impact to enrollment)
- Number of Proposed Lots: None
- Type of Proposed Product: Shoreline Improvement Project
- Approximate Road Configuration: Access to the Park is from Bayberry Drive. No improvements proposed.
- Limits of Disturbance = 0.5 acres
- Modifications Anticipated: None
- Approximate Location of Environmental Features On-Site: Critical area, floodplain, tidal waters, steep slopes, forest
- Impacts of Proposed Development on Environmental Features:
 - Critical area (Limited Development Area & Resource Conservation Area), floodplain, tidal waters, steep slopes, minimal tree clearing
- Conceptual Stormwater Management:

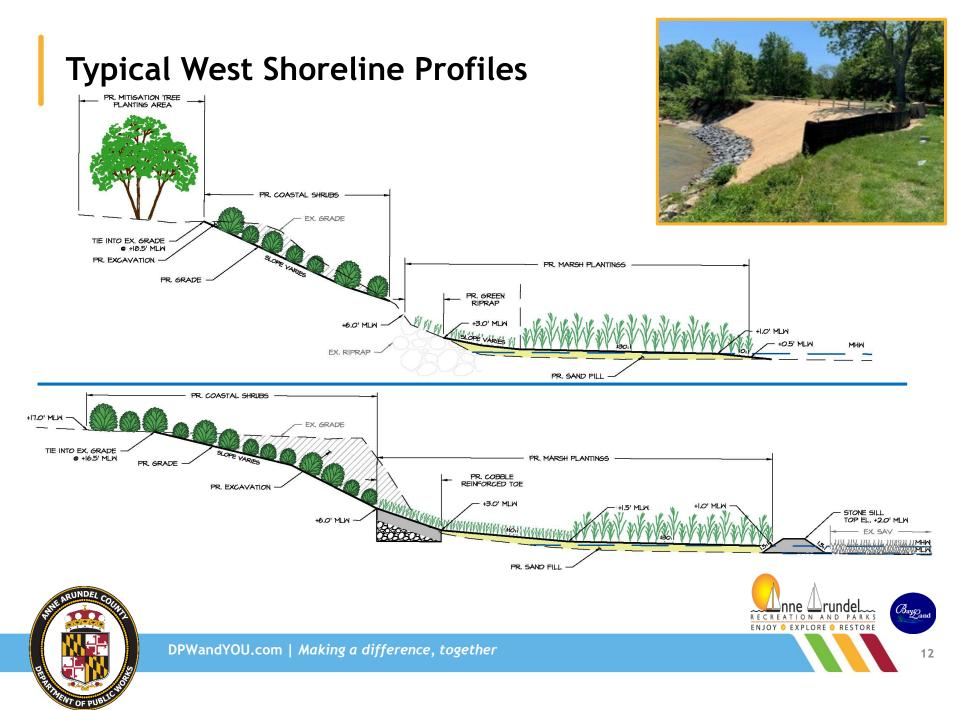


No stormwater management for ADA-compliant permeable paver path and ADA-compliant

parking

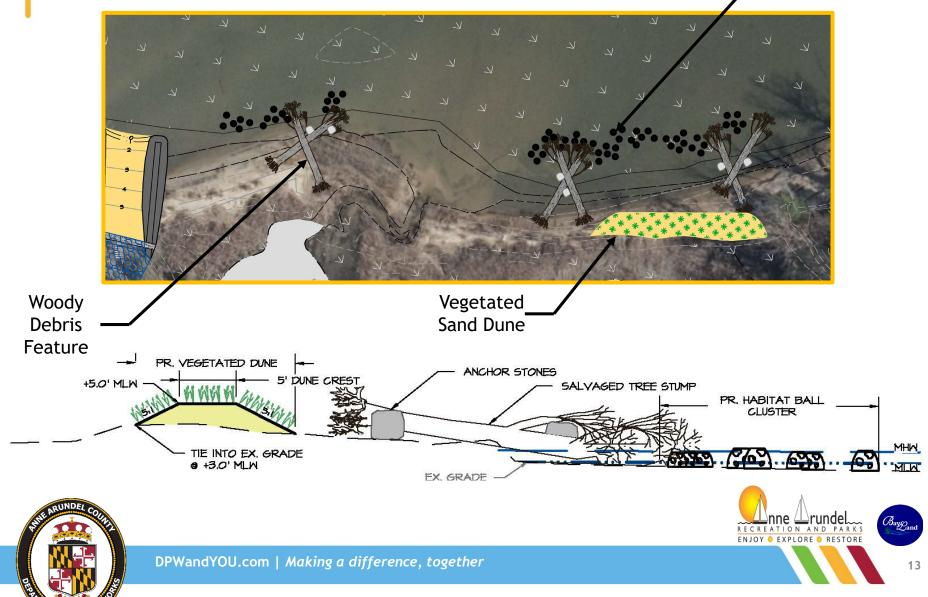






Proposed Design - East Shoreline

Reef Balls for Fish Habitat



Kayak Launch

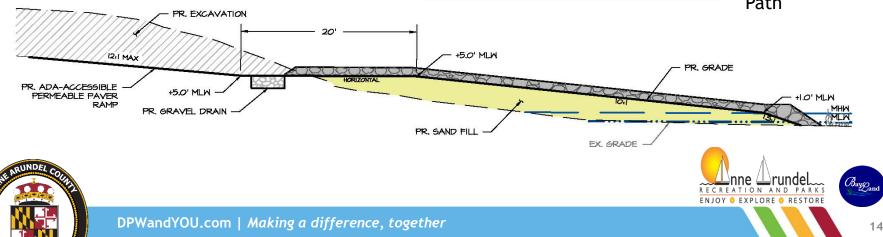
- Install stone groins to act as containment for the sand
- Gentle 10(H):1(V) Slope for safe access
- Loading/unloading area for increased accessibility





ADA Accessible Permeable Paver Path

Sand for Kayak Launch

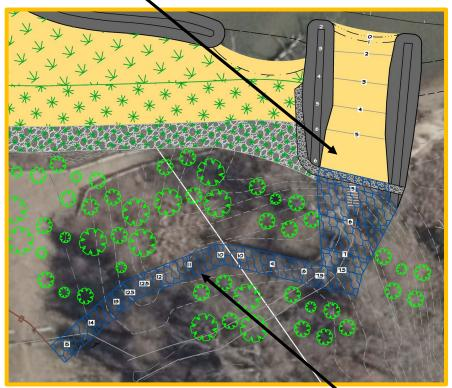


Accessibility Improvements

20 feet of Flat Landing for Loading/Unloading

- Ramped path with handrailing and intermittent landing areas
- ADA- compliant parking will be added in the next design phase



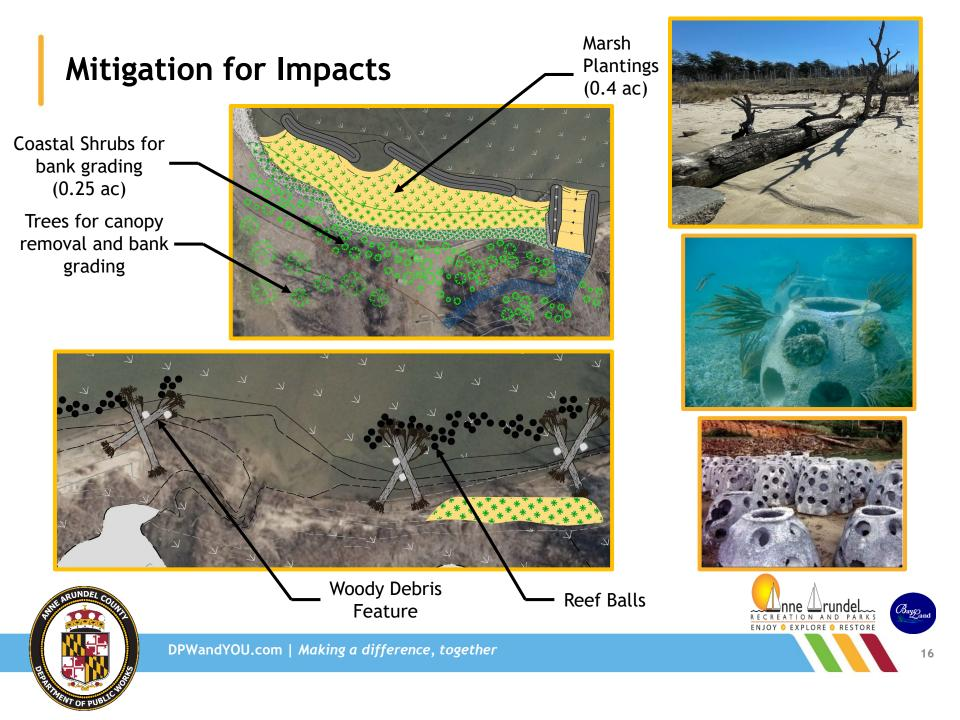


ADA Path





15



Construction Access

- Construction entrance across from 896 Bayberry Drive
- Construction vehicle traffic
 - On-site placement of surplus material to reduce traffic
- Coordination with bus schedule







Spriggs Farm Park Shoreline Improvement Design Goals

- Protect against further coastal erosion by implementing living shoreline techniques
- Provide safe, natural transition from tidal to upland areas
- Provide more formal kayak launch
- Provide ADA-accessible path to kayak launch area
- Increase coastal resiliency of park shoreline and upland area





Schedule for Shoreline Improvements Project

- Finalize Schematic Design June 2023
- Design Development Summer/Fall 2023
- Federal, State & County Permitting Fall 2023 Fall 2024
- Construction Documents Fall 2024
- Construction Winter 2024/2025





We are here

Q & A - Spriggs Farm Park Shoreline Improvements Project

Contact Information

Melissa Harlinski, Project Manager pwharl45@aacounty.org 410-222-4126 (office) 443-871-6264 (cell)

Bruce Bruchey, Project Manager Comments/Questions: <u>drp_capital-projects@aacounty.org</u>

Link to Presentation and Meeting Minutes: <u>https://www.aacounty.org/departments/planning-and-</u> <u>zoning/development/community-meetings/past-meetings-comments/</u>







Bureau of Utility Operations

24-Hour Emergency Water Service: (410) 222-8400 Billing Inquiries: (410) 222-1144



Bureau of Engineering

General Inquiries: (410) 222-7500



Bureau of Waste Management Services

Bulk Trash Service / Curbside Collections: (410) 222-6100



Bureau of Watershed Protection and Restoration

General Inquiries: (410) 222-4240



Bureau of Highways

General Inquiries: (410) 222-7321 Snow Line: (410) 222-4040 Email: hwyscustomercare@aacounty.org

Customer Relations: (410) 222-7582







