Anne Arundel County

Making a difference, together

Public Meeting for Tanyard Springs Park Development

(30% Schematic Design) Project No. P587900

Presented by:

Anne Arundel County Department of Public Works with the Department of Recreation and Parks July 6, 2023 • 7:00PM • Solley Elementary School





Meeting Information

This will be an in-person meeting and will be audio recorded. The link for the meeting recording will be posted on the OPZ website within 24 hours of the meeting.

For questions and comments:

- Please hold all questions until the end of the presentation
- Meeting Minutes will be shared with the Public. The Meeting Minutes will be: Posted on the DRP website; Posted on the OPZ Community Meetings website; and Mailed to the residents that received the mailed notice of this meeting

Additional questions, up to 14 days beyond tonight's meeting, may be submitted through the Office of Planning and Zoning website:

https://www.aacounty.org/departments/planning-and-zoning/development/community-meetings/pastmeetings-comments/





Project Team

Emma Pfefferkorn Project Manager Department of Public Works pwvpfe00@aacounty.org

Bruce A. Bruchey Chief of Planning and Construction Department of Recreation and Parks

Jonathan S. Norman, RLA Project Manager Pennoni Associates





Purpose of Meeting

Design Presentation

Schematic Design (30%) – Active Recreation Areas adjoining residentially zoned and developed lots (17-2-107(a)(1)(iii)

Modification Notification for the removal of two specimen trees.





Tanyard Springs Park Area Map







Project Information

- Project Name: Tanyard Springs Park Development
- Address: 7180 Heritage Crossing, Glen Burnie, MD 21060
- **Owner:** Anne Arundel County
- Existing Use: Vacant Land
- **Proposed Use:** Park
- **Zoning:** C3 – Commercial: General
- Water & Sewer: Prop. Fire Hydrant and Irrigation for MP Field, No Sewer Service



•





Project Information

- Impacted Schools: N/A
- Proposed Lots: N/A
- Chesapeake Bay Critical Area: N/A
- Type of Project: Public
 Capital Improvement
- Total Limit of Disturbance: 8.6 Acres
- **Demolition:** Existing Food Truck Court to be removed
- Stormwater Management: Micro-bioretention Facilities Grass Swales







Project Schedule

Concept Plan – March 2023

Schematic Design Plan – May 2023

Design Public Meeting – July 6, 2023

Submit Permit Package – Fourth Quarter 2023

Bid and Award Contract – Second Quarter 2024

Preconstruction Public Meeting – Summer 2024

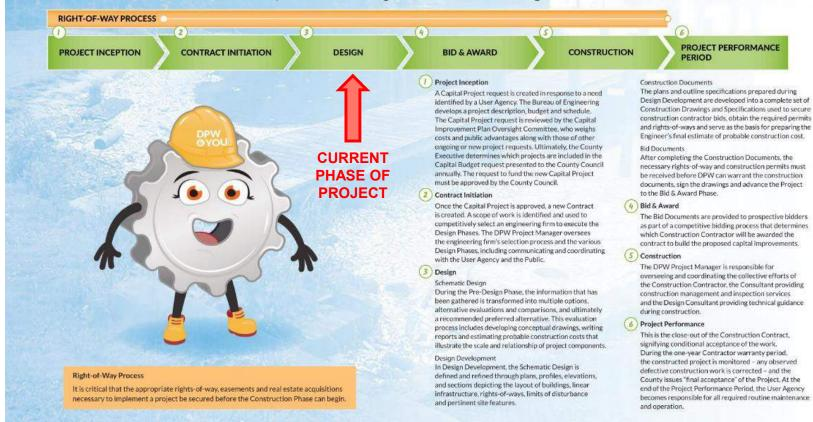
Construction Start – Summer 2024

Construction Completion Date – Summer 2025





Capital Project Life Cycle





DPWandYOU.com | *Making a difference, together*





DPWandYOU.com | *Making a difference, together*



Park Overview

Existing Conditions



View of open field area looking south.

Existing Food Truck Court.



DPWandYOU.com | *Making a difference, together*

Park Overview

Existing Conditions



View of Solley's Cemetery looking south.

Tanyard Trail.



View looking west along Tanyard Springs Lane.



DPWandYOU.com | *Making a difference, together*



LEGEND

PROPERTY LINE

EXISTING STREAM

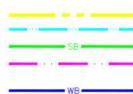
EXISTING STREAM BUFFER

EXISTING NON-TIDAL WETLAND LIMITS

EXISTING 25' WETLAND BUFFER

EXISTING SPECIMEN TREE WITH CRITICAL ROOT ZONE

PROPOSED PRESERVATION EASEMENT











Environmental Features Map



Impacts to Environmental Features

- **Specimen Trees:** Two specimen trees will need to be removed to develop the park. Modification Notifications will be submitted for the removal of these trees.
- **Forest Areas:** Some impact to wooded areas; Approximately 2.06 acres of forest to be removed and 2.00 acres of forest will be retained on-site; Mitigation to occur off-site
- Wetlands and Wetland Buffers: No proposed disturbance
- Stream and Stream Buffers: No proposed disturbance
- Cemetery: 25' Preservation Easement around existing adjacent cemetery; No proposed disturbance

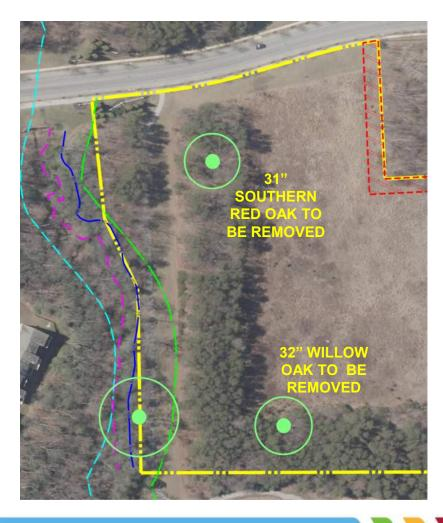
The above features were located by field survey and available Anne Arundel County records.





Specimen Trees

• **Specimen Trees:** Two specimen trees will need to be removed to develop the park. Modification Application will be submitted for the removal of these trees.







Park Improvements Overview

- Walking Paths with a connection to Tanyard Trail
- Lighted Multi Purpose Field
- Baseball/Softball Field
- Basketball Court
- Park Pavilion
- Playground
- Paved Parking Lot
- Overflow Parking Lot



Future Elementary School – Not Included With This Plan; Reserved Area Only





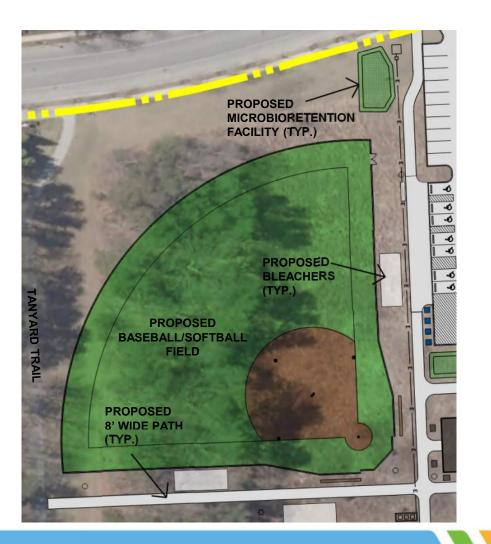


Site Plan



Baseball Field/ Softball Field

- Close to Parking
- Bleachers
- Fencing/Backstop
- Dugout Benches
- Ball Netting







Multi Purpose Field

- Lighted Multipurpose Field
- Focused lighting, LED cutoff fixtures
- Lights out prior to 10 pm
- Bleachers
- Ball Netting



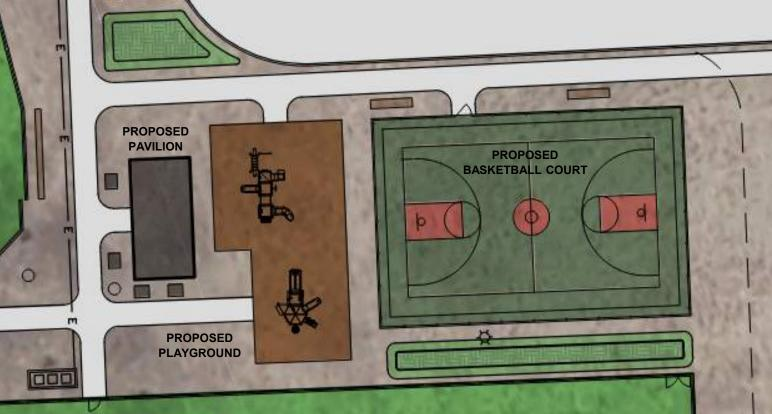


DPWandYOU.com | *Making a difference, together*

z 19

Pavilion, Playground, & Basketball Court

- ADA Accessible
 Amenities
- Rubberized Surface
 for Playground
- Bike Racks
- Picnic Tables around Pavilion







Parking Lot

- 36 total parking spaces
- 7 ADA spaces
- 24' Road Section with Curb and Gutter
- Paths that link to all park amenities
- Portable toilets







Overflow Parking Lot

- Approximately 150 parking spaces
- Provides additional parking for larger park events
- Easily turned into a parking lot to serve the Future Elementary School
- Paths that link to all park amenities
- SWM Facilities



DPWandYOU.com | *Making a difference, together*

Z 22

Stormwater Management

- Stormwater management to be accomplished by microbioretention areas and grass swales
- 8 Microbioretention facilities proposed and 3 grass swales proposed









Forest Conservation

- Some forest clearing will need to happen on the site to accommodate the proposed ball fields
- The majority of the forest along the eastern edge of the property will remain and will be a buffer to the park from the adjacent residential community.
- Forest conservation obligations will be handled offsite. Plantings may be added next to the fields for additional mitigation.



EXISTING SPECIMEN



EXISTING SPECIMEN TREE TO BE REMOVED

DPWandYOU.com | *Making a difference, together*

z 24

Comments

<u>Comments on this project can be submitted to: https://www.aacounty.org/departments/planning-and-</u> zoning/development/community-meetings/past-meetings-comments/

Comment period will be 14 days from this meeting or until July 20.

After reaching the page simply type the name of the meeting (Tanyard Springs Park Development P587900) in the Search bar.

Project team will provide written responses to all comments received on the OPZ website. Written responses will be provided but not as part of the grading permit package.







Bureau of Utility Operations

24-Hour Emergency Water Service: (410) 222-8400 **Billing Inquiries:** (410) 222-1144



Bureau of Engineering

General Inquiries: (410) 222-7500



Bureau of Waste Management Services

Bulk Trash Service / Curbside Collections: (410) 222-6100



Bureau of Watershed Protection and Restoration

General Inquiries: (410) 222-1072



Bureau of Highways

General Inquiries: (410) 222-7321 Snow Line: (410) 222-4040 Email: hwyscustomercare@aacounty.org Customer Relations: (410) 222-7582





Questions?

Please submit comments and questions in writing, and responses will be provided by the project team but not as part of the grading permit package. Responses will also be mailed to all parties that were sent the meeting invite.



DPWandYOU.com | *Making a difference, together*

